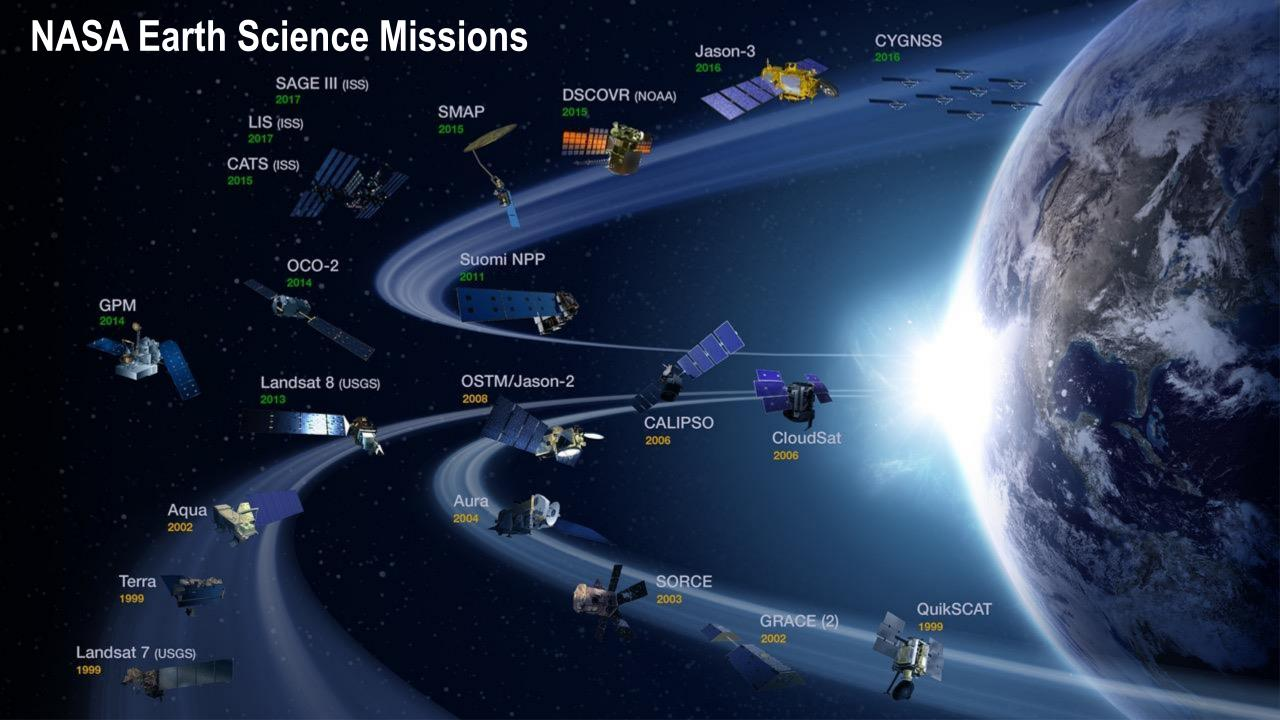
SERVIR: Connecting Space to Village





NASA's Applied Sciences Program

Discovering and demonstrating innovative and practical uses of Earth observations in organizations' policy, business, and management decisions.



Prove-out, develop, and transition applications ideas for sustained uses of Earth obs. in decision making.

Capacity Building

Build skills and capabilities in US and developing countries to access Earth observations to benefit society.



Mission Planning

Identify applications early in mission lifecycle and integrate end-user needs in mission design and development.

Countries Around the World Need Satellite Data



Problem:

- Many of the most complex challenges linked to national security and prosperity occur in data-scarce environments
- Most countries lack the capacity to use satellite data and geospatial technologies to manage risks and safeguard economic growth



SERVIR connects space to village by helping developing countries use satellite data to address critical challenges in food security, water resources, weather and climate, land use, and natural disasters. A partnership of NASA, USAID, and leading technical organizations, SERVIR develops innovative solutions to improve livelihoods and foster self-reliance in Asia, Africa, and the Americas.



What and Who is SERVIR?



"Connecting space to village"

A joint initiative of USAID and NASA that partners with regional technical institutions around the world to get Earth observation information into the hands of decision-makers to improve development outcomes.



- Societal benefit from space
- 20+ satellites, data free and open
- Major research portfolio
- Limited internationally

- Poverty reduction and resilience
- Working on data-dependent issues in data-scarce places
- International field presence

Regional hubs









Hub partners















Private sector partners: Google @esri DigitalGlobe





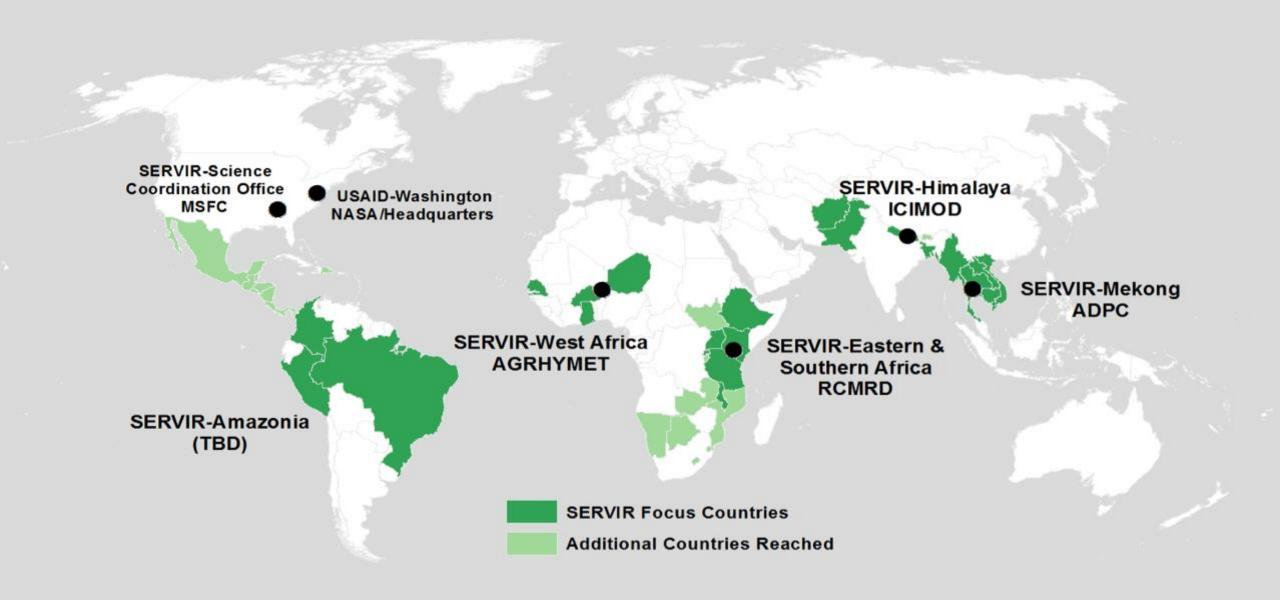




Research collaborators:

19 universities and research centers located in 14 states (in the U.S.)

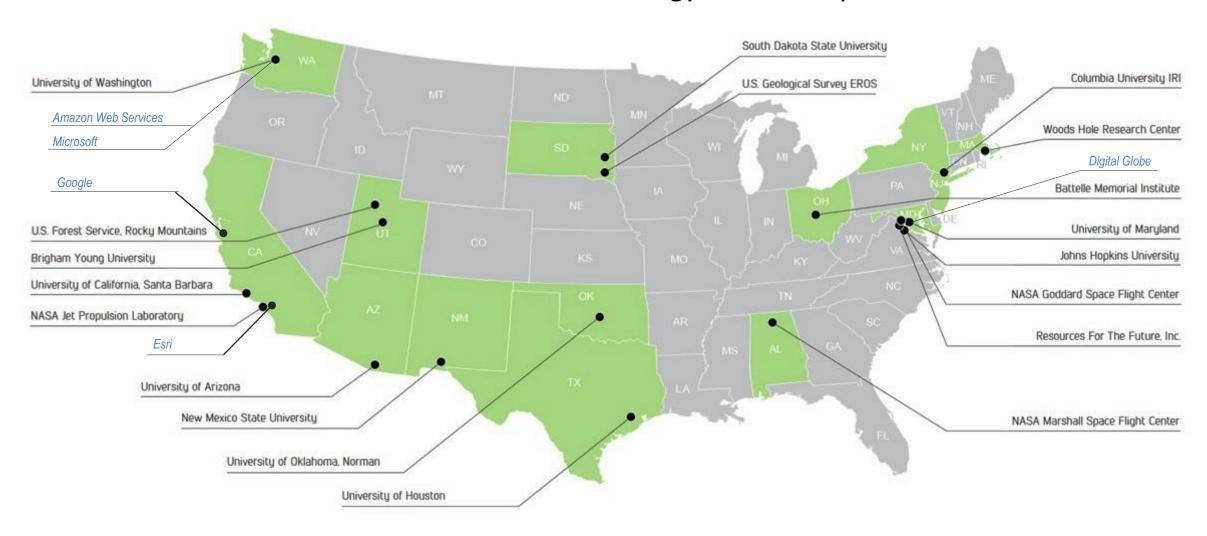
Working in Over 40 Countries



Reaching Across the U.S.



SERVIR's U.S. Research Collaborators and Technology Partnerships



SERVIR Approach

SERVIR

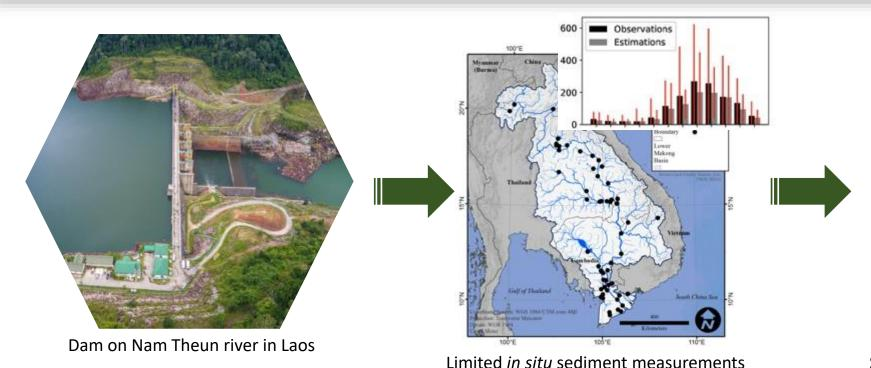
- Leverage <u>American leadership and comparative advantage</u> of NASA, USAID, U.S. companies, and U.S. universities and science agencies
- Build <u>lasting institutional capacity</u> to address priority resilience issues related to security and prosperity – food, water, disasters, land
- Tap into the most innovative and appropriate <u>applications</u> of science and technology to develop replicable, adaptable solutions







Monitoring Sedimentation In the Mekong River



Historical and Operational Monitoring of Surface Sediments in the Lower Mekong Basin Using Landsat and Google Earth Engine Cloud Computing

SERVIR's work was featured on the front page of the June issue of Remote Sensing

New dam construction and changes in land cover and land use is having a significant impact on sediment loads and water quality throughout the Lower Mekong basin.

Previously, to assess sediment concentration, decision makers had to rely on their sparse network of *in situ* water quality stations in the Mekong River Basin.

sites used to compute model accuracy

SERVIR and the Mekong River Commission implemented a model leveraging the entire Landsat archive, allowing users to supplement limited station data with satellite products. The model output enables dam managers to reduce the impact of sedimentation on fisheries downstream.

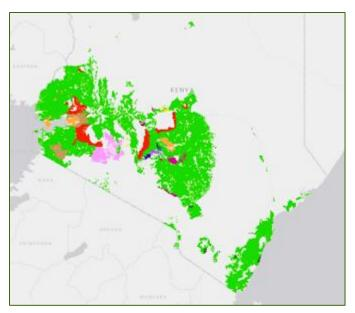
(Courtesy of USAID)

SERVIR Crop Masks Leads to Kenya Agricultural Insurance System



Kenya's State Department of Agriculture (SDA) used SERVIR Eastern and Southern Africa's high-resolution, country-wide agricultural crop mask map to design their pilot Agricultural Insurance System to provide payouts to farmers during incidences of crop failure.

- Previous attempts to develop such a system was prohibitively expensive and time consuming.
- SERVIR-E&SA is strengthening the capacity of SDA to use the latest multi-satellite data and integration techniques to update the crop masks on an annual basis to ensure the sustainability of the insurance system.



New crop mask developed to support food security in Kenya




Crop map value discussed in Africa Business Daily. (Courtesy of USAID)

Detecting and Responding to Forest Fires in Nepal



SERVIR's Forest Fire Monitoring System displayed in Nepal government lobbies (Courtesy of USAID)



Red dots indicate forest fire hot spots, as detected by the satellite thermal sensors

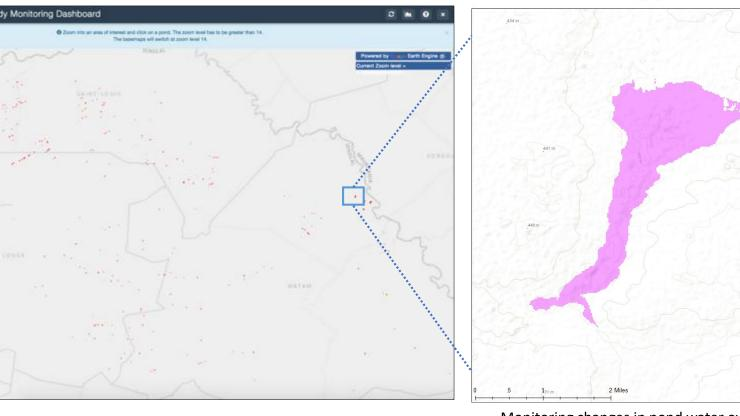
Through SERVIR's fire monitoring system, use of satellite data is firmly embedded in Nepal's government Forest Department. This system triggers action and response on the ground, especially in remote areas of the country.

Monitoring Small Water Bodies in West Africa for Pastoralists

Pastoralists in parched West African rangelands are always in search of ponds with water for their livestock. SERVIR has developed a tool that scans the latest satellite data and updates a map of available water in those ponds. This information is relayed to the pastoralists by radio and cellphones.



Pastoralists in West Africa searching for water and forage. (Courtesy of USAID)



Using latest satellite observations, SERVIR monitors thousands of small ephemeral ponds across the Senegal to determine the availability of water

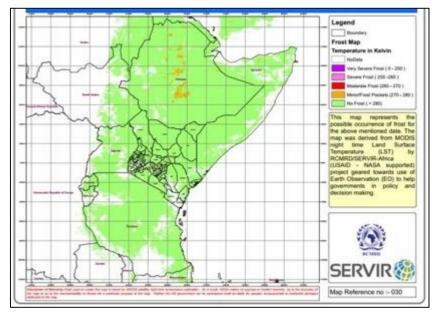
Monitoring changes in pond water over time

Forecasting and Mapping Frost for Kenyan Tea Farms

SERVIR's satellite-based monitoring and forecasting of frost conditions in the Kenyan tea growing regions has spurred insurance companies to offer new, frost insurance riders to farmers. The satellite data has been used to adjudicate insurance claims and provides great opportunities for taking preventive actions, such as harvesting the tea leaves before a frost. This information is relayed to the farmers at local collection points.



SERVIR team meeting with Kenyan tea farmers to understand possible mitigation options based on frost forecasting information. (Courtesy of USAID)



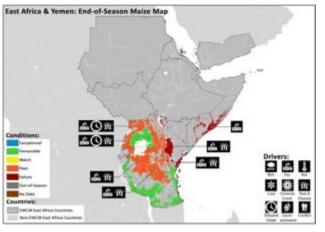
SERVIR frost occurrence map showing affected areas in Kenya (orange areas)



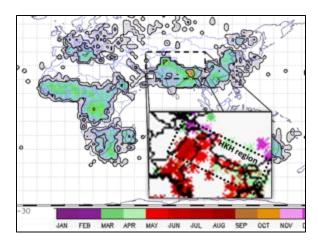
Tea leaves affected by frost

Replicable and Scalable Solutions

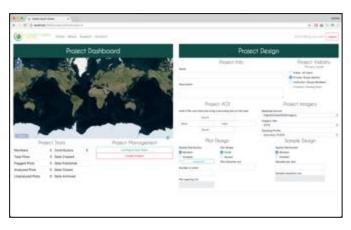




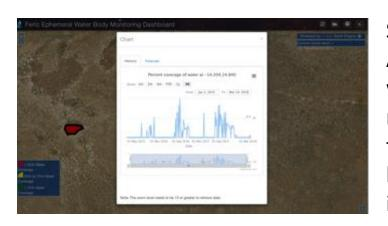
GeoGLAM Crop
Monitor was created
for individual
countries and is
being expanded to
the Greater Horn of
Africa through
SERVIR



Thunderstorm monitoring and forecasting was created for SERVIR-HKH region and has been expanded to the Mekong region



Collect Earth was created by FAO, Mapcha was created by SERVIR-Mekong. Joining efforts, Collect Earth Online is being expanded as a global service.



SERVIR-West
Africa's small
water body
mapping service
for pastoralists is
being expanded
in East Africa

Partnerships and Collaborations



Private Sector - Esri-USG - USGS

NASA
USAID

2018 Intergovernmental/NGO/Academic
Intergovernmental/NGO/Academic

FRO, ITC, Mercy Corps, Red Cross

Private Sector **Private Sector** Google, Amazon, DigitalGlobe USG SORA, USFS, USGS, SilvaCarbos **NASA** CBP, ASP, R&A & Initiatives **USAID** Regional and bilateral missions FTF, Biodiversity

SERVIR is a U.S. "Asset" to Position Strategically



SERVIR generates many forms of value

Advances security, prosperity, and resilience

- Stronger science and technology capacity to solve food, water, disaster, and land challenges
- Better data for the U.S. and our partners in critical regions through extensive research collaborations

Furthers American values and policy goals

- Incentivizing data sharing and collaboration across borders in critical areas
- Science diplomacy engages future scientists, women, and youth with the U.S.

Reduces reliance on U.S. assistance and building countries' self-reliance

- Strengthening institutions to use science and technology for development over the long term
- Improving efficiency and accountability of our partners, helping them make better use of scarce resources

Fosters U.S. leadership in science and technology for society

- Leading U.S. tech companies extend their reach in emerging markets, benefitting more people
- At the cutting edge of Earth observation for development through a unique collaboration model

